# Weather Apps

#### The Weather Channel



The Weather Channel provides the most accurate and relevant weather information whenever weather matters to you. With 200+ meteorologists and, our ultra-local forecasting technology, we provide you with the weather tools you need to plan your day, week, or even the next hour.

https://play.google.com/store/apps/details?id=com.weather.Weather&feature=search\_result#?t= W251bGwsMSwxLDEsImNvbS53ZWF0aGVyLldIYXRoZXIiXQ..

## Weather, Radar, Alerts, and Quakes

🖫 📶 💶 8:09 PM



Elecont Weather (eWeather HD) is the most informative Android application about the environment: Current weather and weather forecasts from different weather providers, NOAA weather alerts, latest earthquakes, live radar, geomagnetic storm forecast, pressure change indicator and moon and sun calendar, METAR

https://play.google.com/store/apps/details?id=com.Elecont.WeatherClock&feature=search\_result #?t=W251bGwsMSwxLDEsImNvbS5FbGVjb250LldIYXRoZXJDbG9jayJd

#### Marine Weather by Blufin

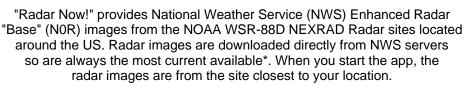


Great for boating, fishing, sailing, and surfing! Includes all US coastal regions inshore and offshore, Great Lakes, Alaska, Hawaii, and Puerto Rico.

https://play.google.com/store/apps/details?id=com.bluefinengineering.android.marineweather&fe ature=search\_result#?t=W251bGwsMSwxLDEsImNvbS5ibHVIZmluZW5naW5IZXJpbmcuYW5kc m9pZC5tYXJpbmV3ZWF0aGVyll0.

Radar Now





https://play.google.com/store/apps/details?id=com.usnaviguide.radar\_now&feature=search\_result #?t=W251bGwsMSwxLDEsImNvbS51c25hdmIndWlkZS5yYWRhcl9ub3ciXQ..

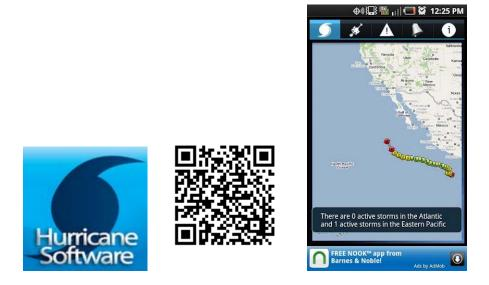
#### AccuWeather



AccuWeather for Android has all of the accurate and localized weather information and interactive features that you need! With AccuWeather for Android, you can plan your day and make personal or future plans with confidence knowing that you will be safeguarded from weather interruptions.

https://play.google.com/store/apps/details?id=com.accuweather.android&feature=search\_result# ?t=W251bGwsMSwxLDEsImNvbS5hY2N1d2VhdGhlci5hbmRyb2lkII0.

Hurricane Software



Hurricane tracking application to give you the most up to-date and reliable hurricane coordinates data and high resolution maps. Satellite Images, Warning Information, Storm Tracks and More

https://play.google.com/store/apps/details?id=Hurricane.Software&feature=search\_result#?t=W2 51bGwsMSwyLDEslkh1cnJpY2FuZS5Tb2Z0d2FyZSJd

# <u>Tools</u>

## **GPS** Essentials



The most complete GPS tool on market: Navigate, manage waypoints, tracks, routes, build your own dashboard from 45 widgets.

https://play.google.com/store/apps/details?id=com.mictale.gpsessentials&feature=search\_result# ?t=W251bGwsMSwxLDEsImNvbS5taWN0YWxlLmdwc2Vzc2VudGlhbHMiXQ...

TideApp



Brings tidal charts and data right to your Android Mobile Phone. The application displays a list of the current tide conditions, along with daily highs and lows with their accompanying times. In addition, you may view the very same tide information in the future, perfect for trip planning.

https://play.google.com/store/apps/details?id=com.atlantistech.android.tideapp&feature=search\_r esult#?t=W251bGwsMSwxLDEsImNvbS5hdGxhbnRpc3RIY2guYW5kcm9pZC50aWRIYXBwII0.

## Marine Traffic



Real-time ships positions based on Automatic Identification System (AIS). Watch the positions reported by more than 35000 vessels per day on an interactive Google map.

The application provides worldwide coverage of more than 850 ports and a significant number of open-sea areas.

Port arrivals and departures are recorded in real-time. Search for port statistics, vessel details, historical data and estimated time of arrivals.

<u>https://play.google.com/store/apps/details?id=com.marinetraffic&feature=search\_result#?t=W2</u> <u>51bGwsMSwxLDEsImNvbS5tYXJpbmV0cmFmZmljII0</u>.

# NOAA Ocean Buoys



The NOAA Ocean Buoys application provides users with access to live data transmitted from over 120 buoys scattered throughout North America, Alaska, Hawaii, Canada, Europe, and the Caribbean. Most buoys provide information about current wave heights, wave periods, wind speed, wind direction, air temperature, water temperature, atmospheric pressure, pressure tendency, and dew points. One of the best tools for professionals and general enthusiasts alike

https://play.google.com/store/apps/details?id=com.asburymobile.noaaoceanbuoys&feature=sear ch\_result#?t=W251bGwsMSwxLDEsImNvbS5hc2J1cnltb2JpbGUubm9hYW9jZWFuYnVveXMiXQ...

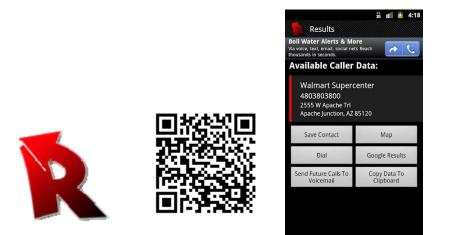
### Dropbox



Dropbox is a free service that lets you bring all your photos, docs, and videos anywhere. After you install Dropbox on your computer, any file you save to your Dropbox will automatically save to all your computers, your Android device, and even the Dropbox website! With the Dropbox app, you can take everything that matters to you on the go.

https://play.google.com/store/apps/details?id=com.dropbox.android&feature=featuredapps#?t=W251bGwsMSwyLDIwMywiY29tLmRyb3Bib3guYW5kcm9pZCJd

# Reverse Lookup



Easily perform a reverse lookup of any unknown number in your call history (or entered manually) after caller info is found, user can save contact, dial number, block future calls, map location, and more.

https://play.google.com/store/apps/details?id=com.esmobile.reverselookupfree&feature=search\_ result#?t=W251bGwsMSwxLDEsImNvbS5lc21vYmlsZS5yZXIcnNlbG9va3VwZnJIZSJd

### **Business Calendar**



Business Calendar is a complete calendar application that is synchronizing with your Google calendars!

<u>https://play.google.com/store/apps/details?id=mikado.bizcalpro&feature=search\_result#?t=W25</u> <u>1bGwsMSwyLDEsIm1pa2Fkby5iaXpjYWxwcm8iXQ</u>..

Zyrtec



Who will show up to your outdoor gatherings? Or follow you to work in the morning? Ragweed? Bluegrass? Will it be sunny or cloudy? Now you'll know, with AllergyCast from the makers of ZYRTEC®. It's just the info you need to... LOVE THE AIR

https://play.google.com/store/apps/details?id=com.mcneil.zyrtec.allergycast.activity&feature=sea rch\_result#?t=W251bGwsMSwxLDEsImNvbS5tY25laWwuenlydGVjLmFsbGVyZ3ljYXN0LmFjdGl2aX R5II0.